

MILITARY INSTALLATION AREA PROFILES

Supporting Maryland's Military Communities



Military installation Study Areas

Aberdeen Proving Grounds
Andrews Air Force Base
Army Research Lab, Adelphi
Coast Guard Yard
Fort Detrick
Fort Meade
Indian Head Naval Warfare Center
Naval Surface Warfare Center, Carderock
National Naval Medical Center*

Patuxent Naval Air Station
Walter Reed Medical Center*

*combined into one study area because of locations

MDP Staff Contributors

Aaron Tomarchio

Mike Paone

Mike Lettré

Mark Goldstein

Jesse Ash

Jane Traynham

Tom Nasuta

Melissa Appler

Amy Chen

Karen Maisenhalder

Kate Ellis

Mark Praetorius

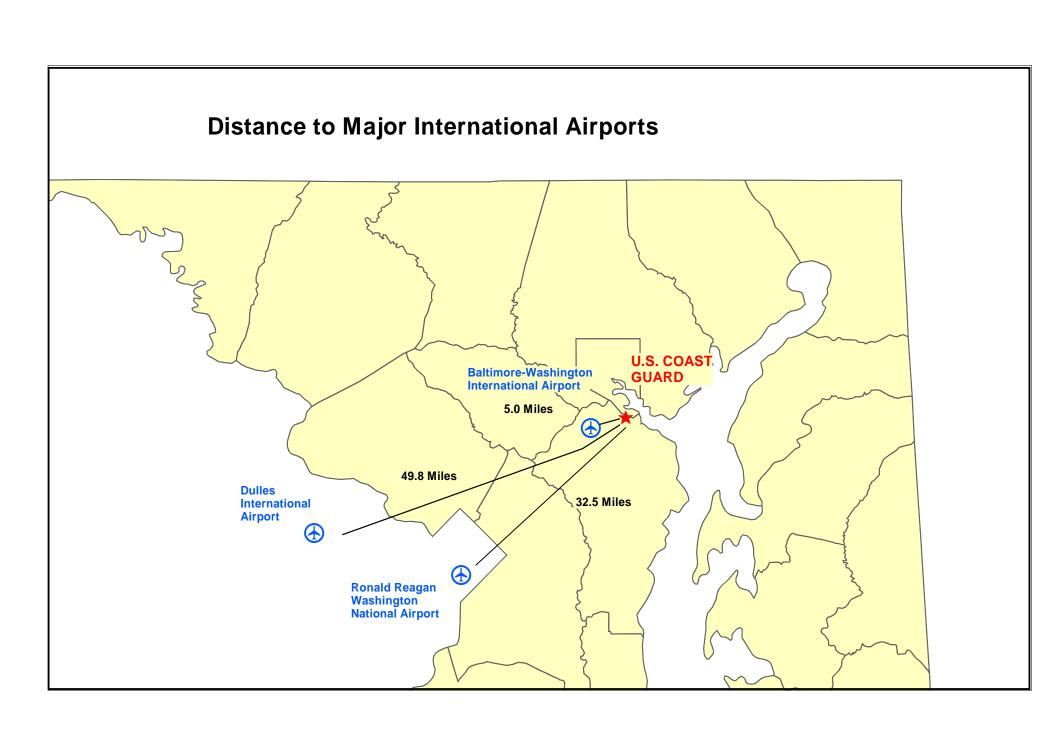


301 West Preston Street, Suite 1101
Baltimore, Maryland 21201
410-767-4500 Toll free: 1-877-767-6272 TTY Users: Maryland Relay

www.mdp.state.md.us

Coast Guard Yard Study Area





Coast Guard Yard Study Area

Location

Miles to Baltimore: 6.1

Miles to D. C.: 32.4

Miles to BWI Airport: 5.0

Miles to Reagan Nat. Air.: 32.5

Miles to Dulles Airport: 49.8

Population

2000 71,145 2025 84,508

US Bureau of the Census & Balt. Metropolitan Council Round 6 Forecasts



Median Housing Value

Sales \$142,000 Assessed \$110,270

MD PropertyView, & Sales file, 2003

Median Income

Households \$ 43,207 Families \$ 49,371

US Bureau of the Census, 2000 Census

The base is located in the Curtis Bay area of Anne Arundel County, just south of Baltimore City. This area of the County is highly developed and the surrounding area contains a significant amount of industrial uses with some commercial and residential uses in the area. The base is located within the County's priority funding area and has good access to the Baltimore Beltway and the I-95 corridor.

Employment

Class of Worker (by place of work - 2000)

Total	31,980
Private wage and salary workers	24,244
Local government workers	2,049
State government workers	1,394
Federal government workers	2,162
Self-employed workers & unpd family	2,127

US Bureau of the Census, Cen sus Transportation Planning Package, 2000

Workers by Industry (by place of work - 2000)

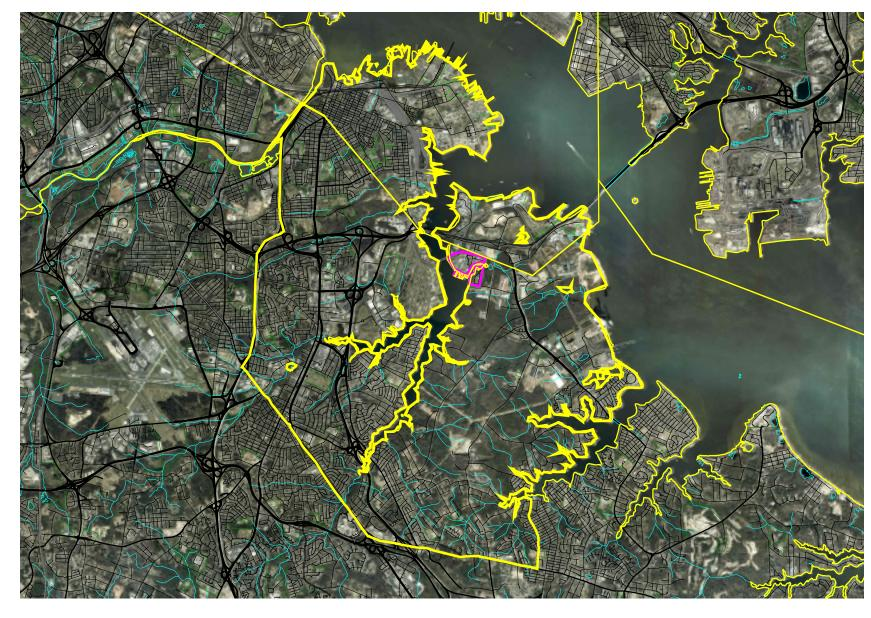
Total	31,980
Manufacturing	5,391
Retail trade	5,008
Construction	2,917
Educ., health & social services	2,808
Public administration	2,678
Transportation & warehousing & utilities	2,467
Wholesale trade	2,381
Other	8,305
US Bureau of the Census, Census Transportation Planning Package, 2000	

Overview Maps, Housing and Schools:

Aerial Imagery
Year Built for Residential Single Family Units
Housing Charts
2002 Land Use
Priority Funding Area
Generalized Zoning
Sewer Service
School Locations
School Chart

For the Coast Guard Yard Study Area

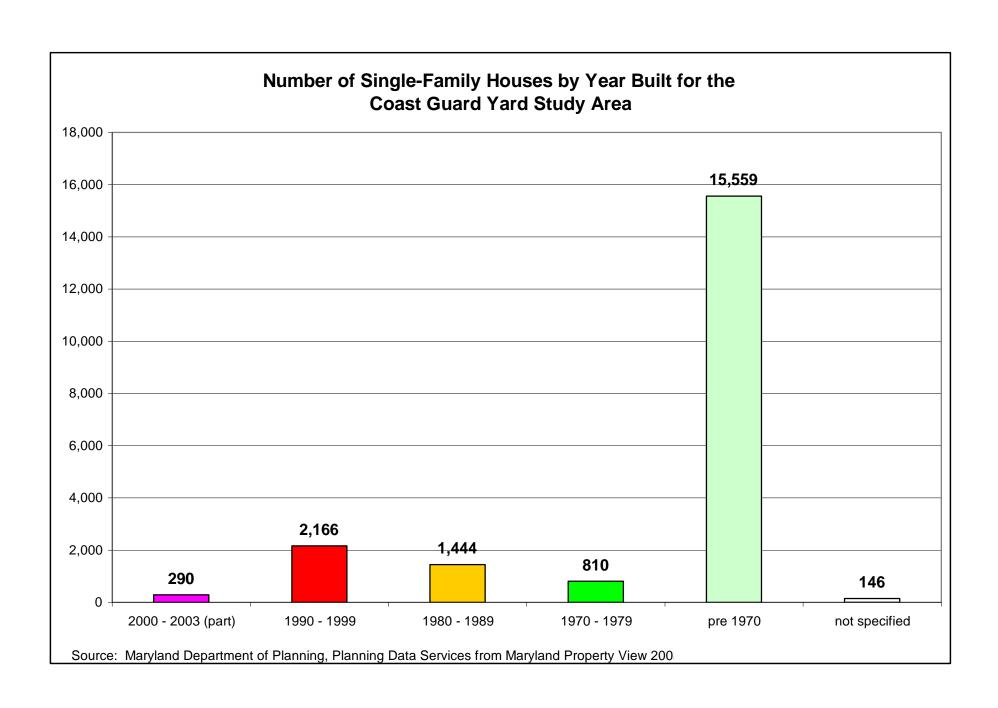
Coast Guard Yard - Aerial Image 2002



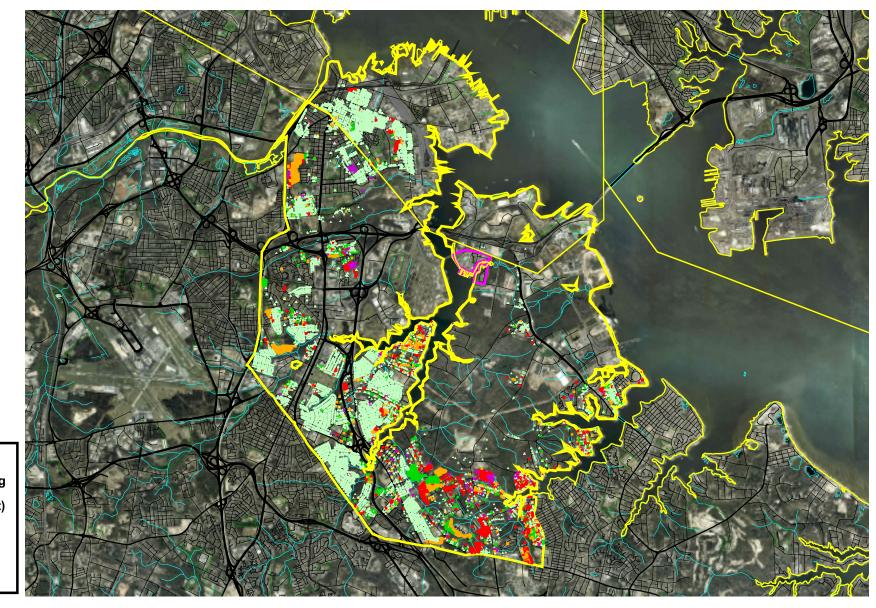


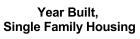
5





Coast Guard Yard - Year Built, Single Family Housing, 2002 Aerial Image





- 2000 2003 (part) 1990 1999 1980 1989 1970 1979

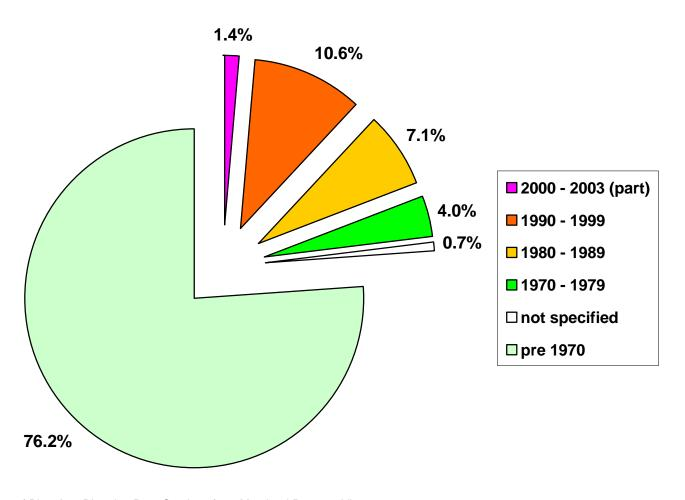
- 1969 or earlier



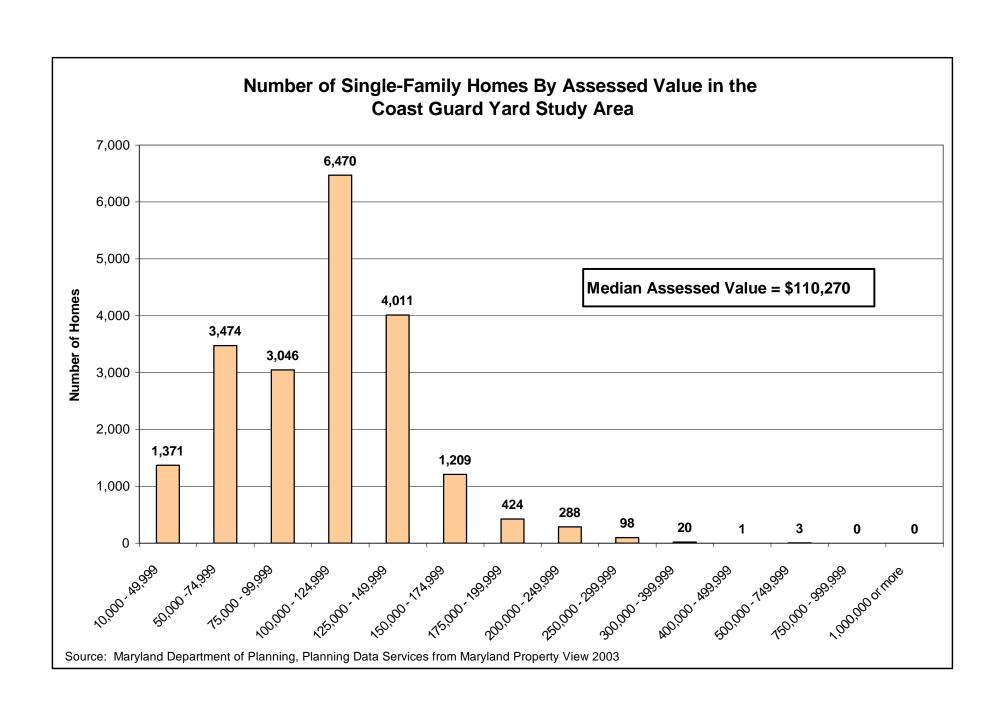


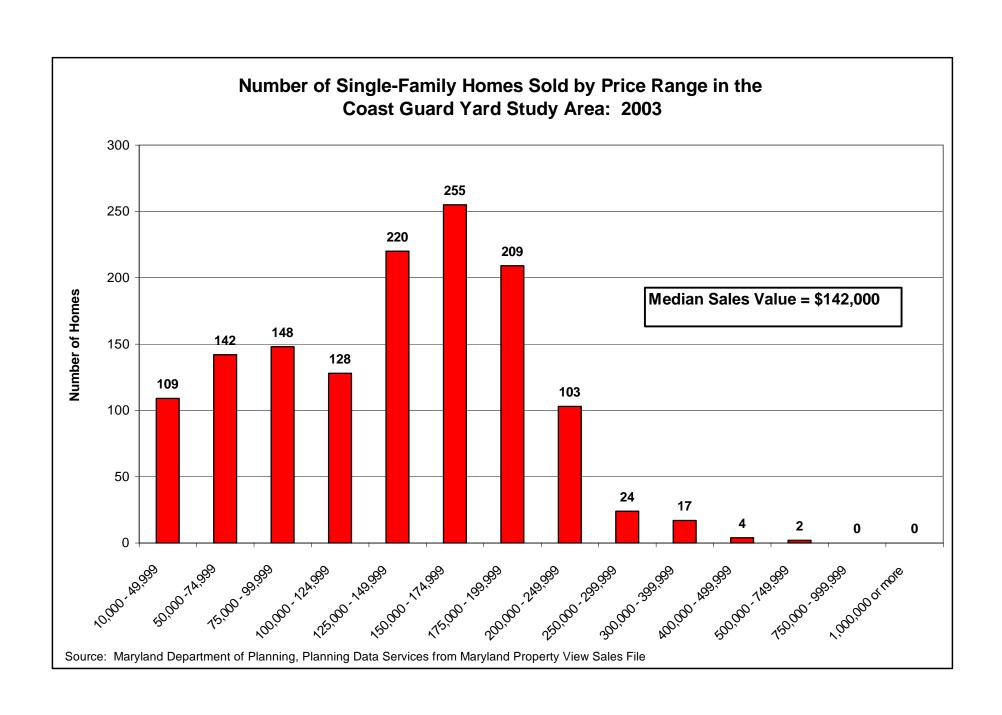




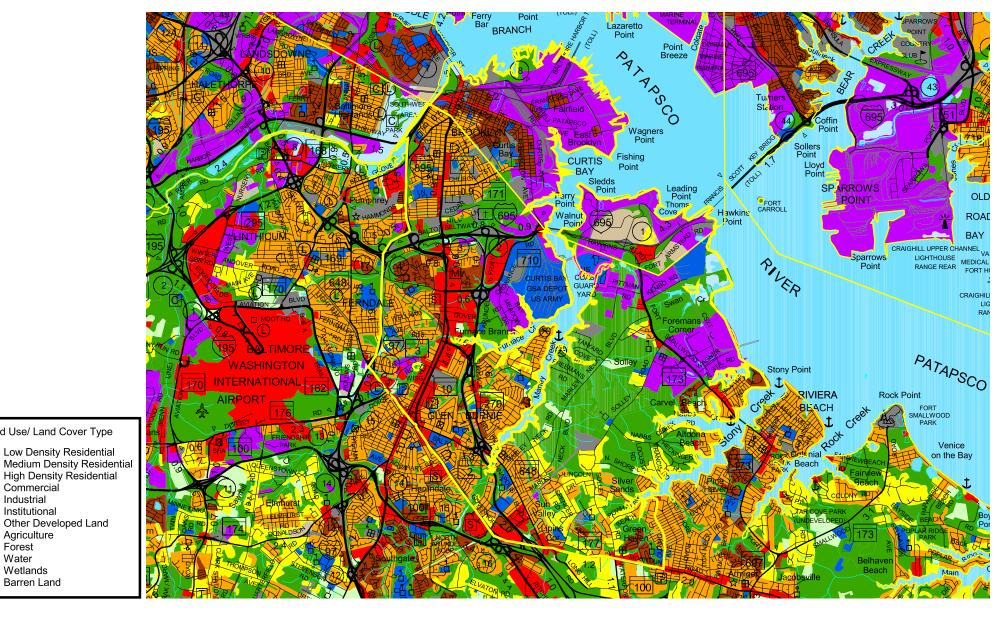


Source: Maryland Department of Planning, Planning Data Services from Maryland Property View 2003





Coast Guard Yard - 2002 Land Use/ Land Cover





Land Use/ Land Cover Type

Commercial Industrial Institutional

Agriculture Forest Water Wetlands Barren Land

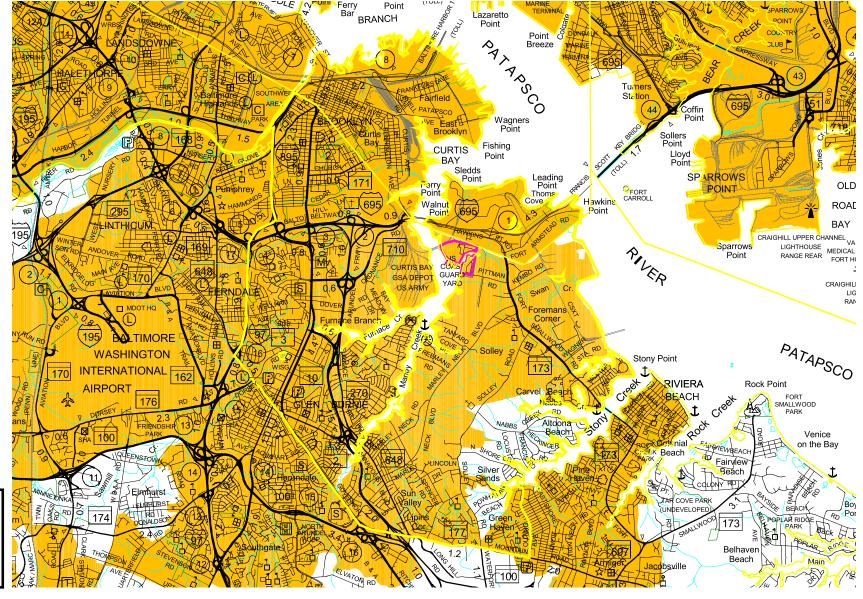
Low Density Residential

Other Developed Land





Coast Guard Yard - Priority Funding Area



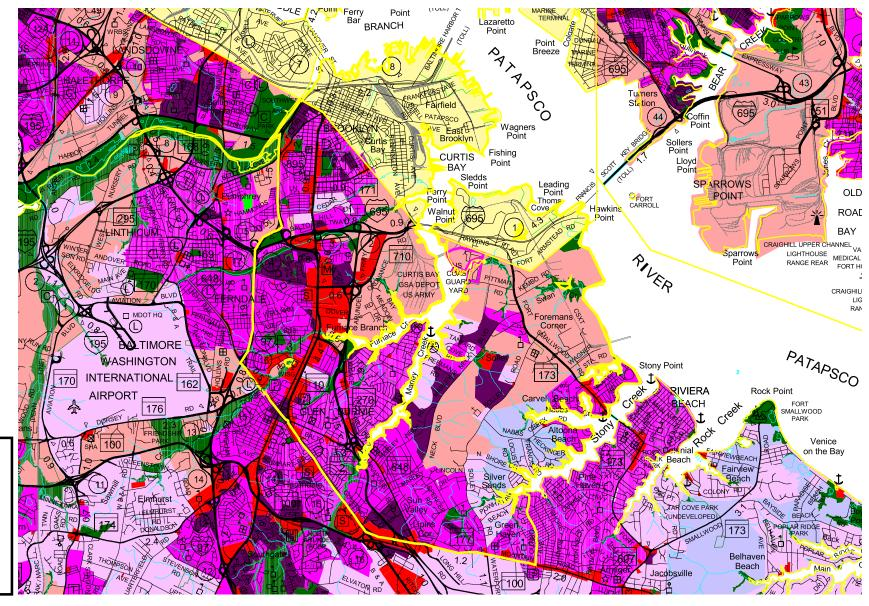
Priority Funding Area -Comment Area: NO YES







Coast Guard Yard - Generalized Zoning





Generalized Zoning Classification

LOW DENSITY RESIDENTIAL

MEDIUM DENSITY RESIDENTIAL

HIGH DENSITY RESIDENTIAL

MODERATELY PROTECTIVE
MOST PROTECTIVE

RIGHT-OF-WAY VERY LOW DENSITY RESIDENTIAL

5

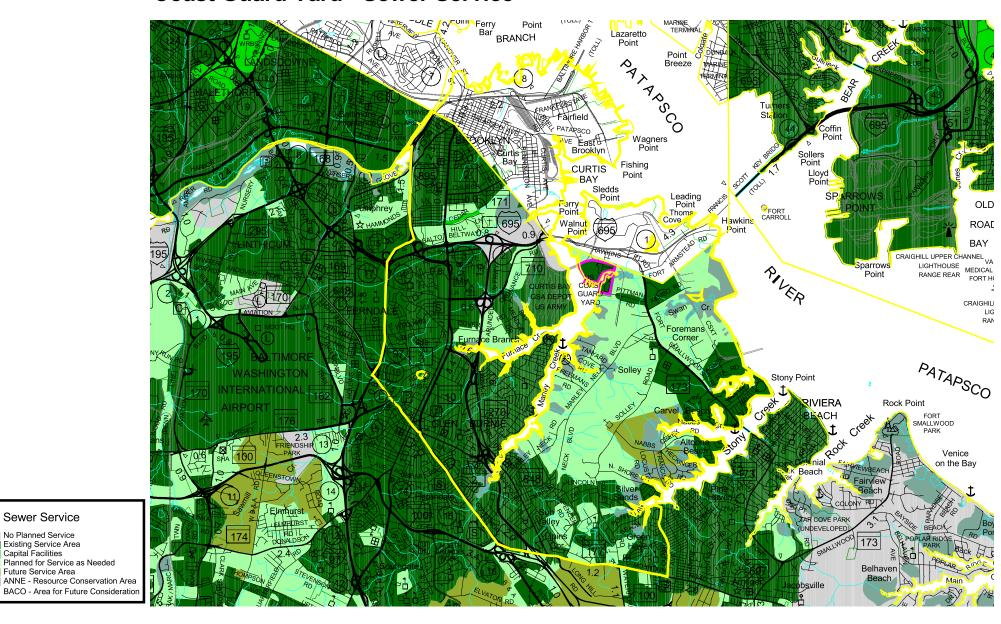
COMMERCIAL INDUSTRIAL

MUNICIPALITY

MIXED USE LEAST PROTECTIVE



Coast Guard Yard - Sewer Service





Planned for Service as Needed

Sewer Service

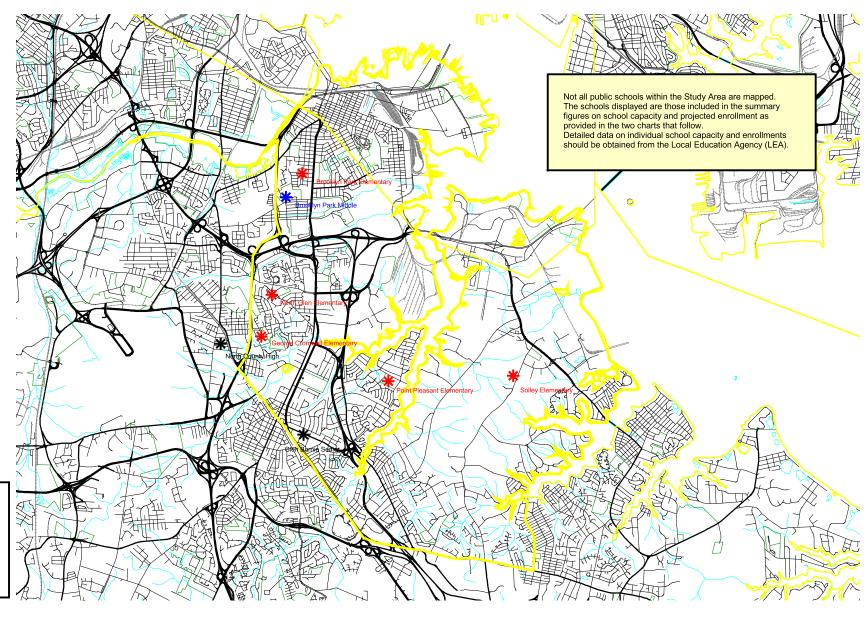
No Planned Service Existing Service Area Capital Facilities

Future Service Area

5 Miles 5



Coast Guard Yard - Public Schools



Public Schools

***** Elementary School

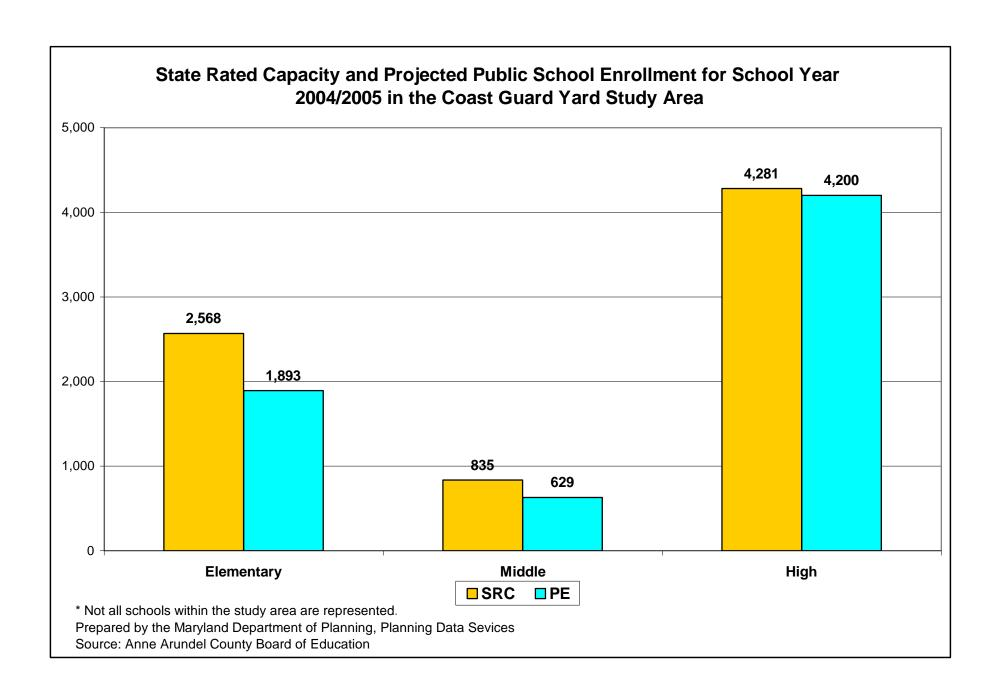
***** Middle School

* High School





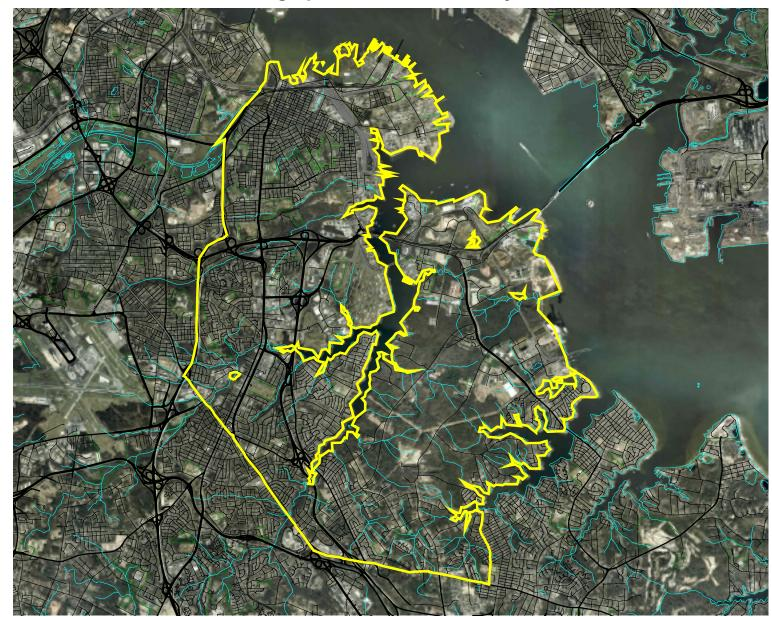




Demographic Characteristics of Persons Living in the

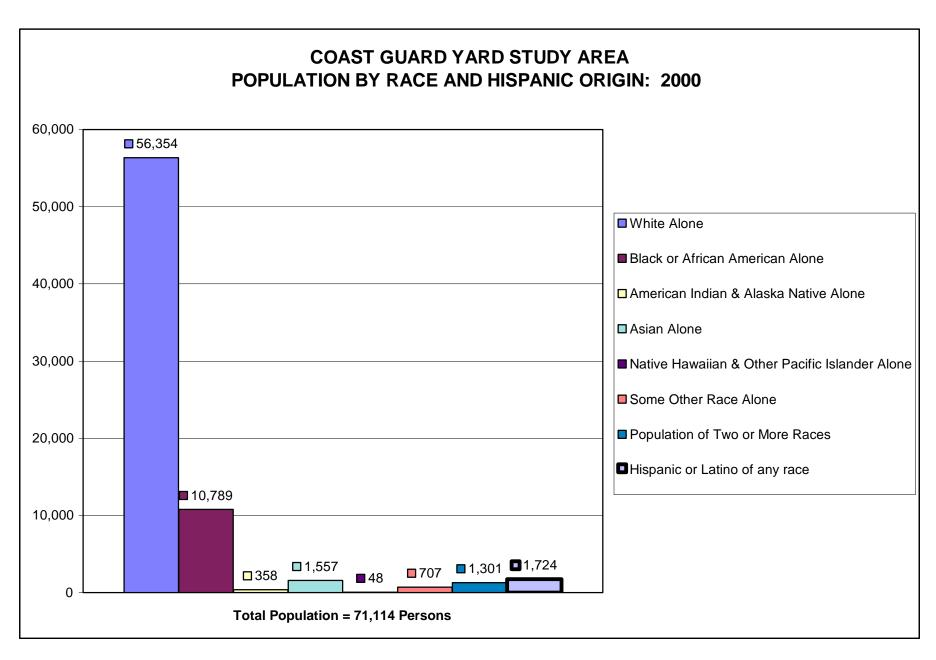
Coast Guard Yard Study Area

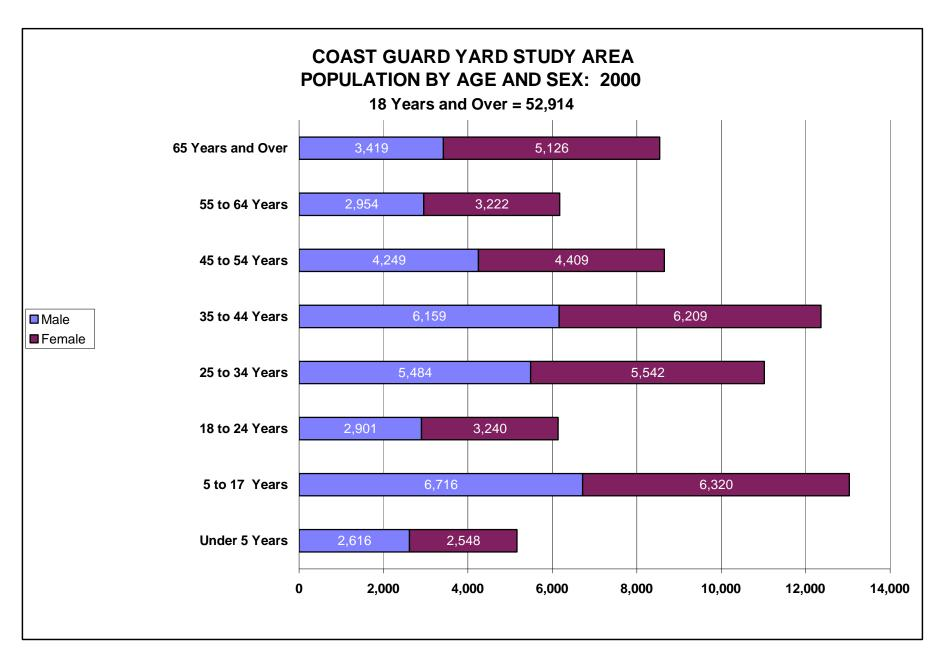
Reference Map - Coast Guard Yard Census 2000 - Demographic Characteristics by Place of Residence

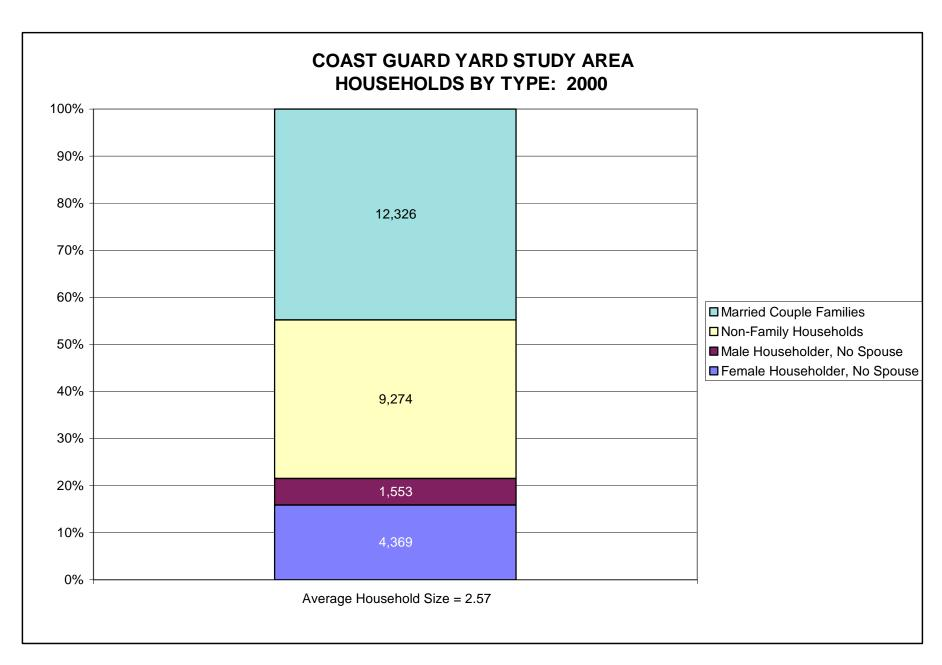


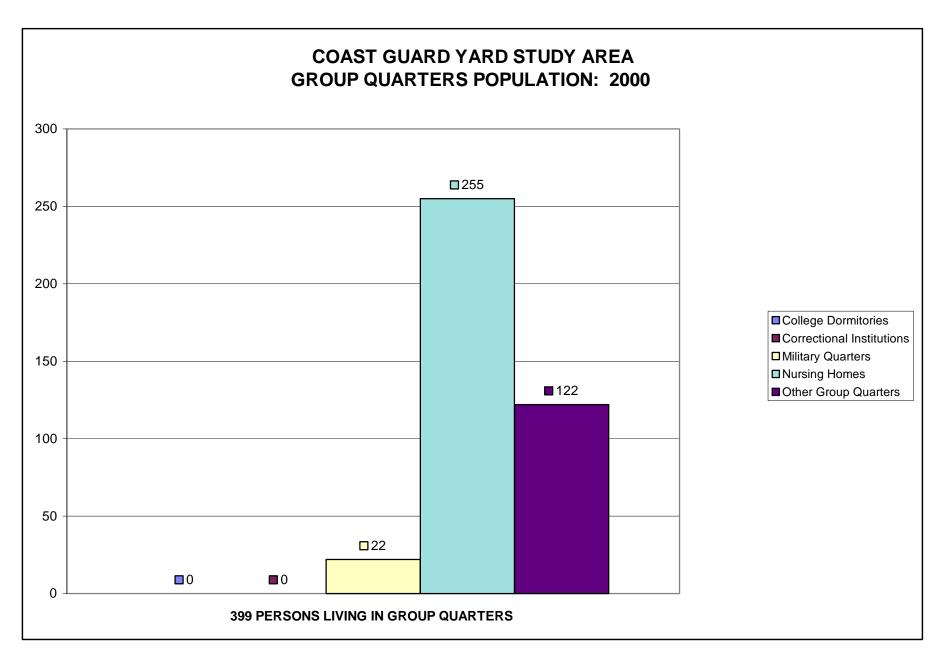
Study Area

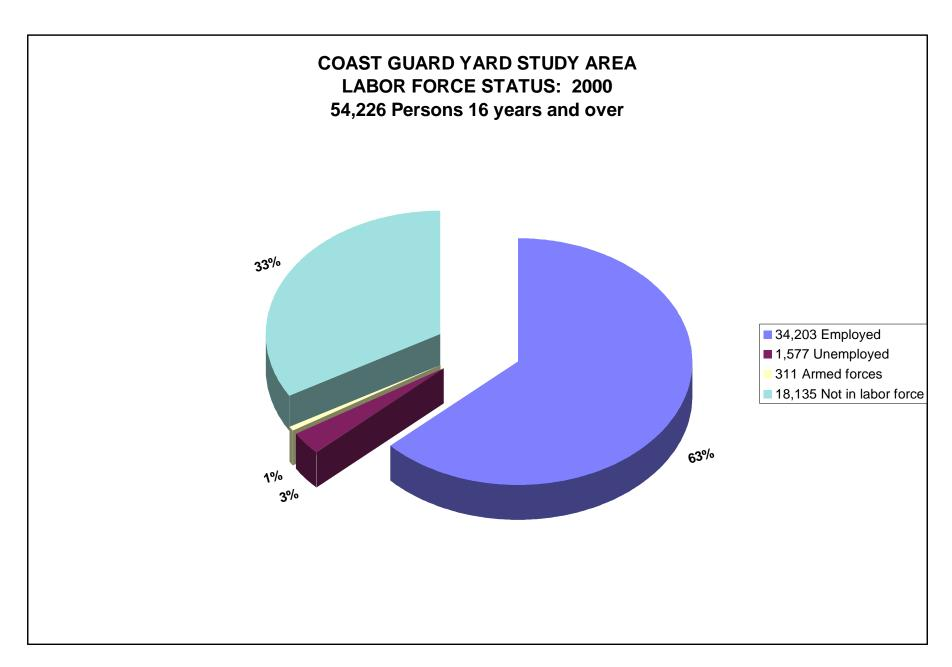
5 Miles

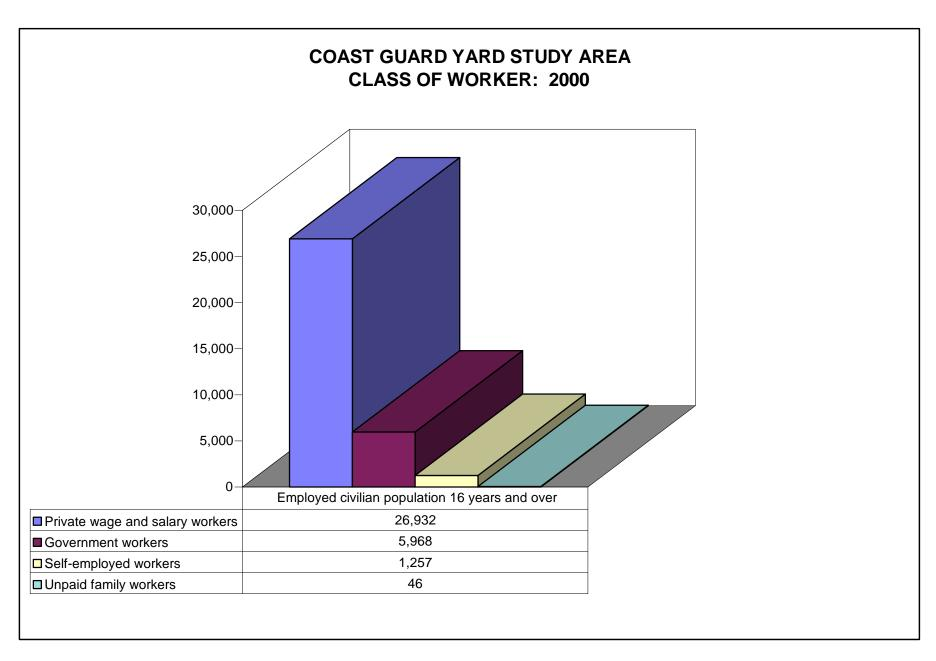


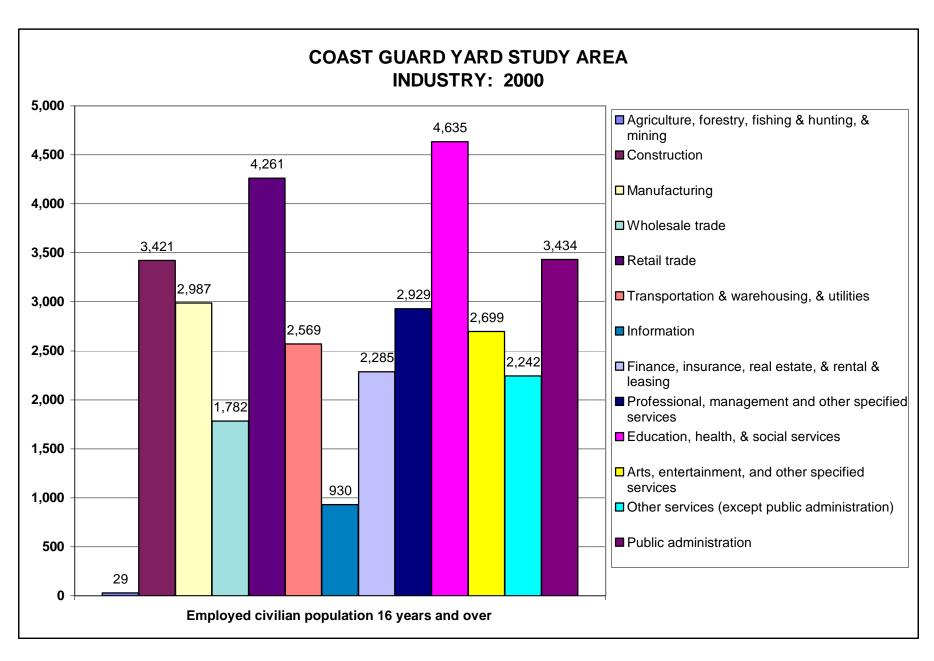


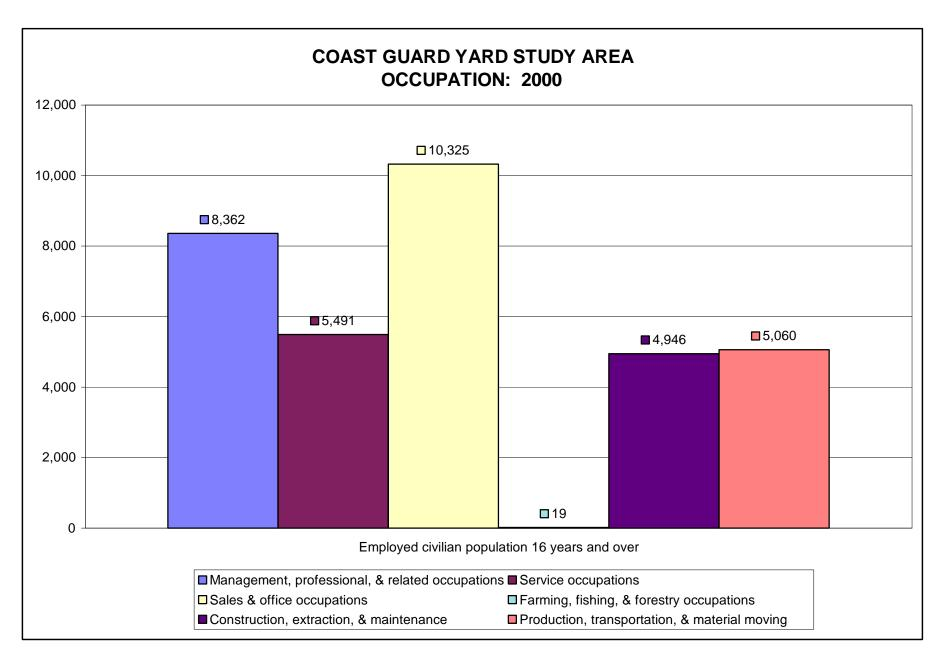


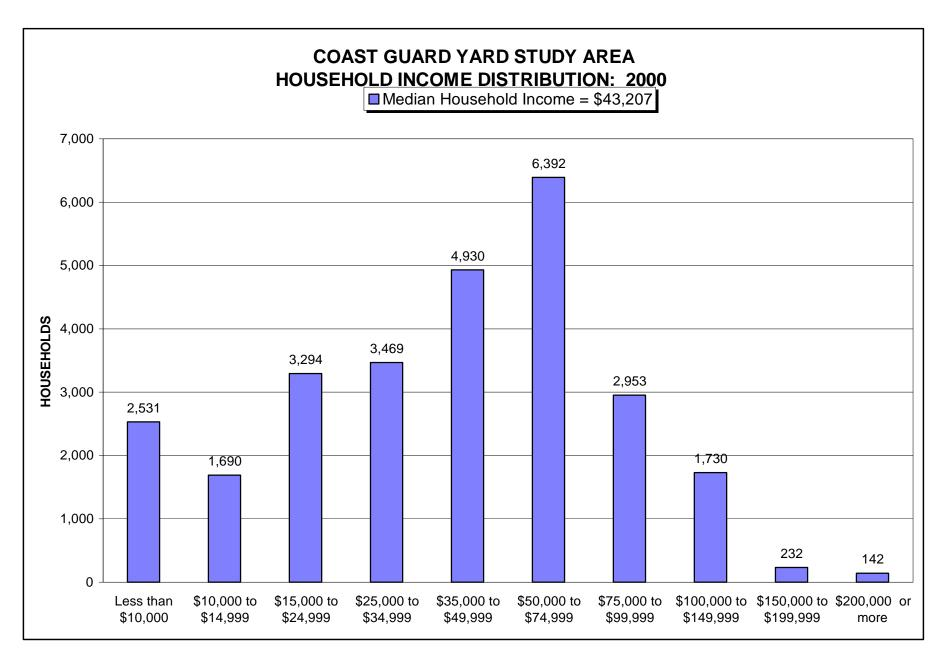


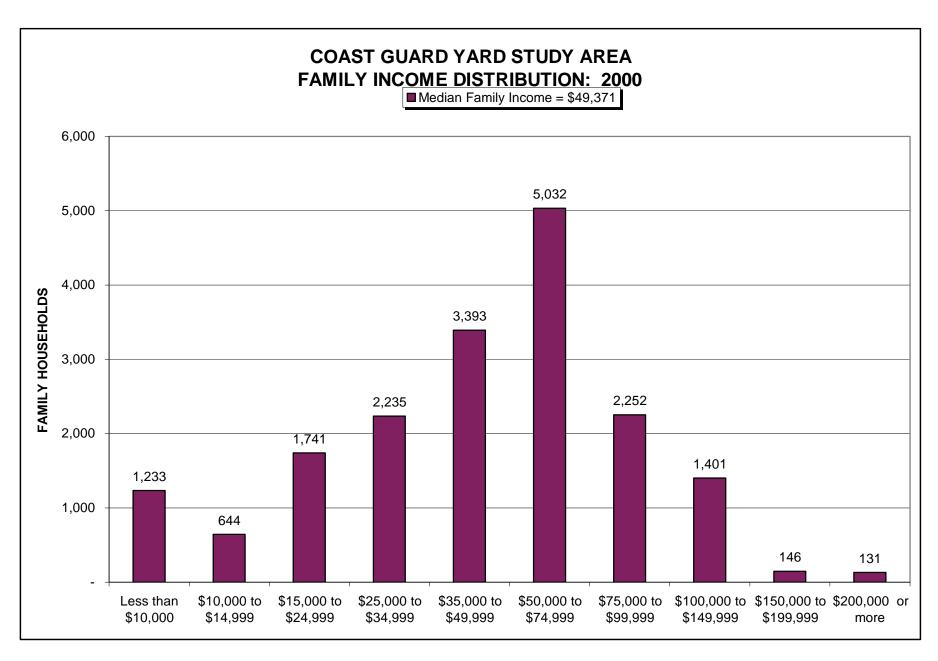


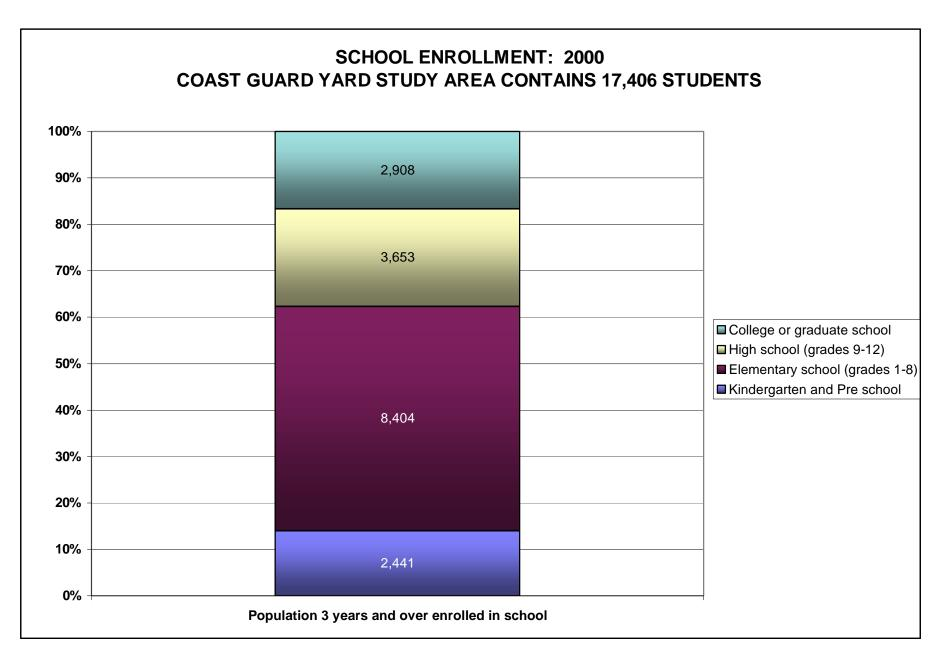


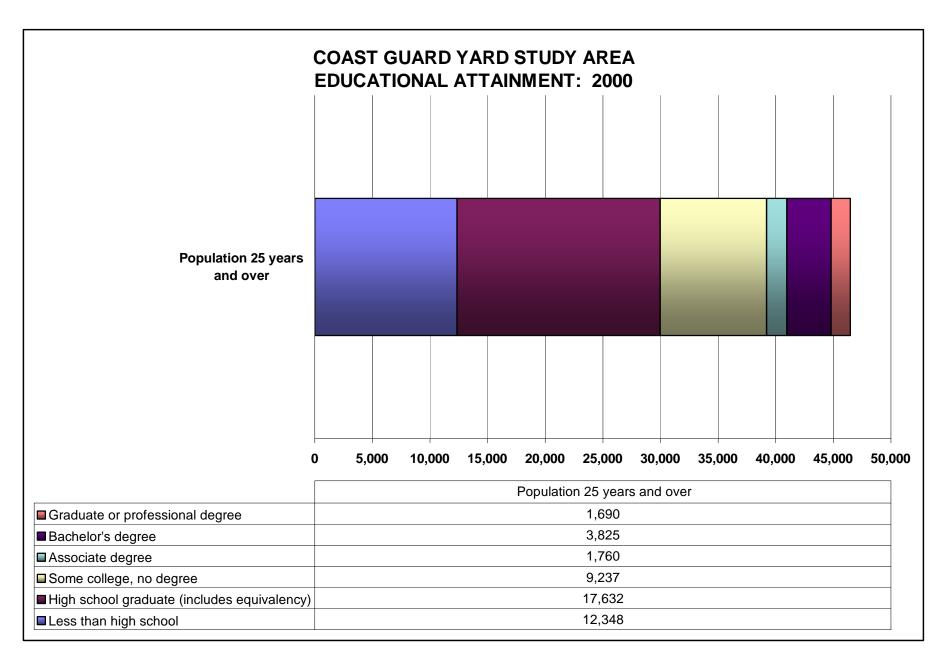


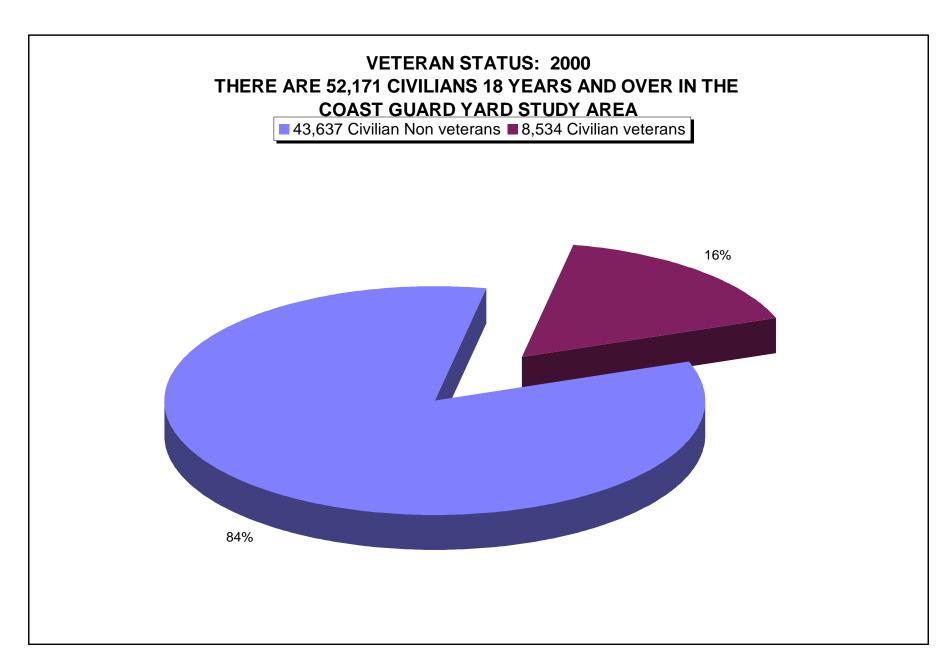


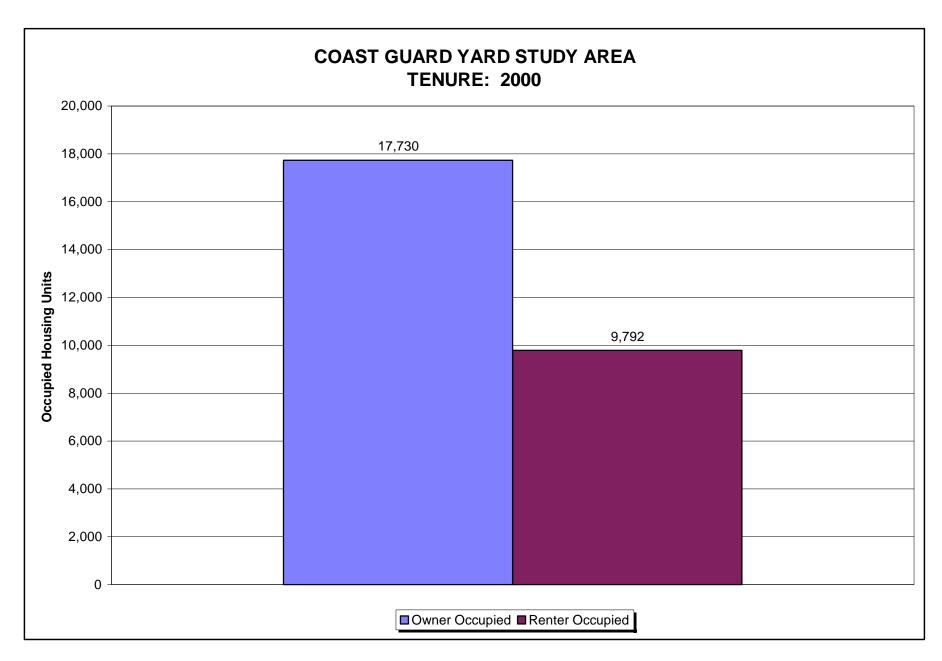


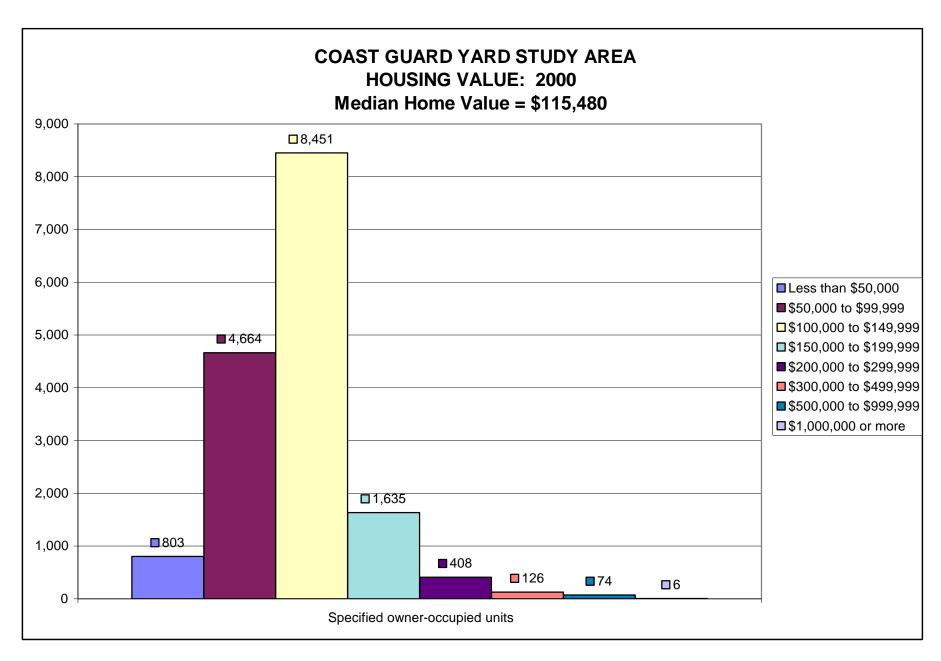


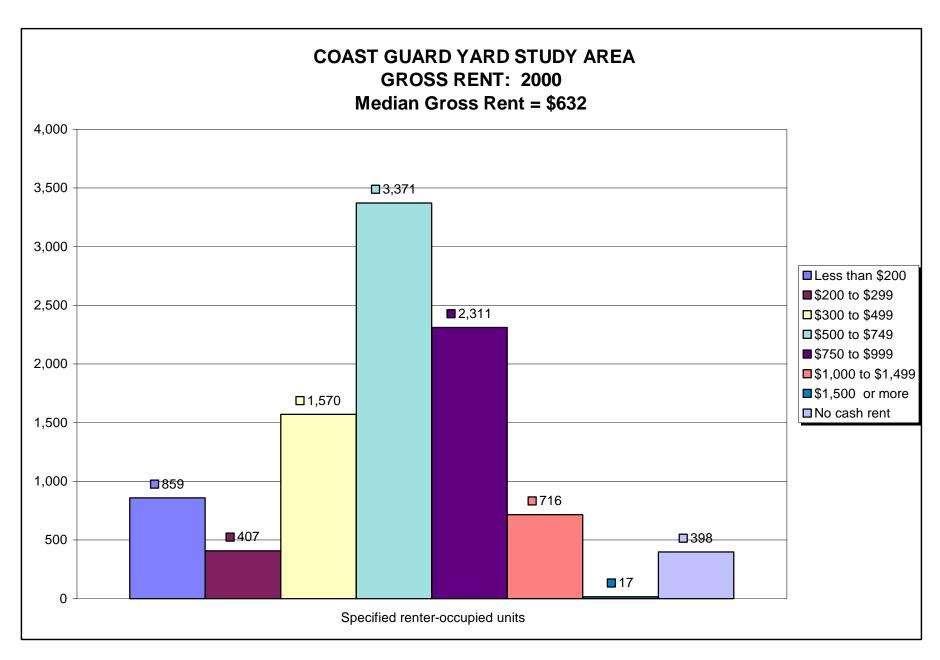


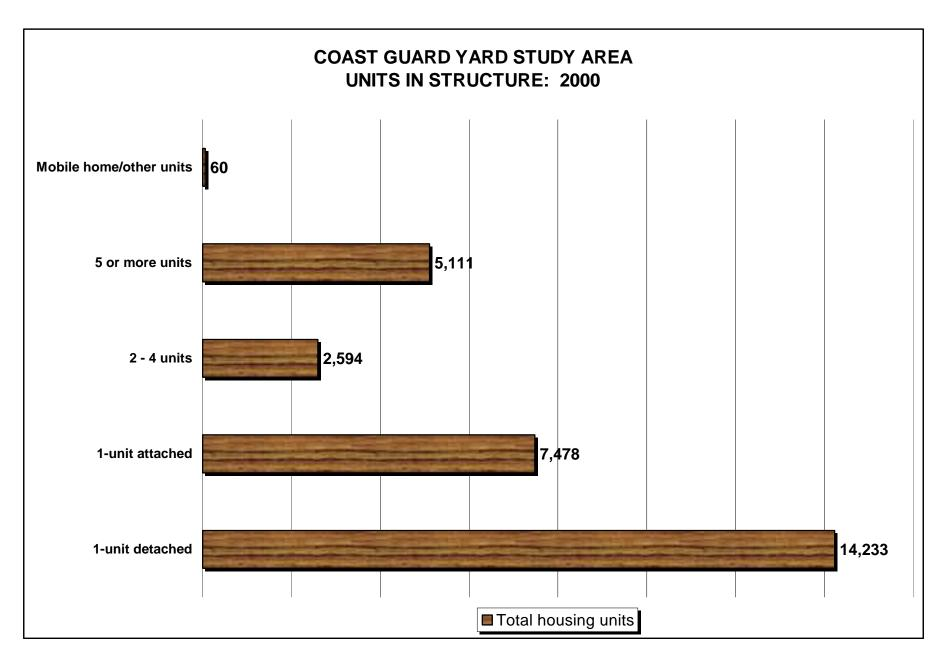


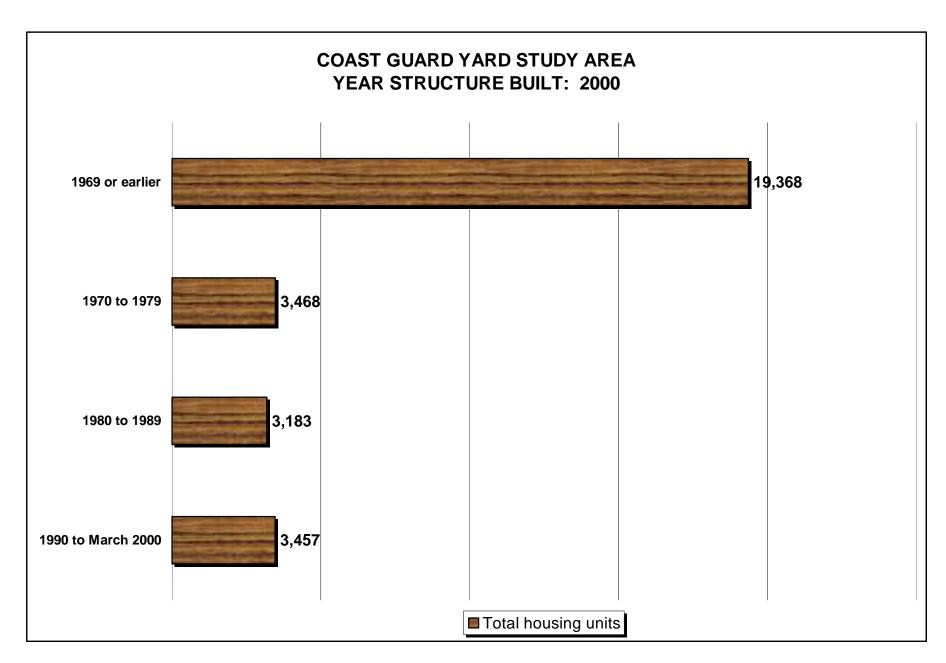












Prepared by the MD Department of Planning, Planning Data Services. Source: U. S. Department of Commerce, Bureau of the Census.

Characteristics of Persons Working in the

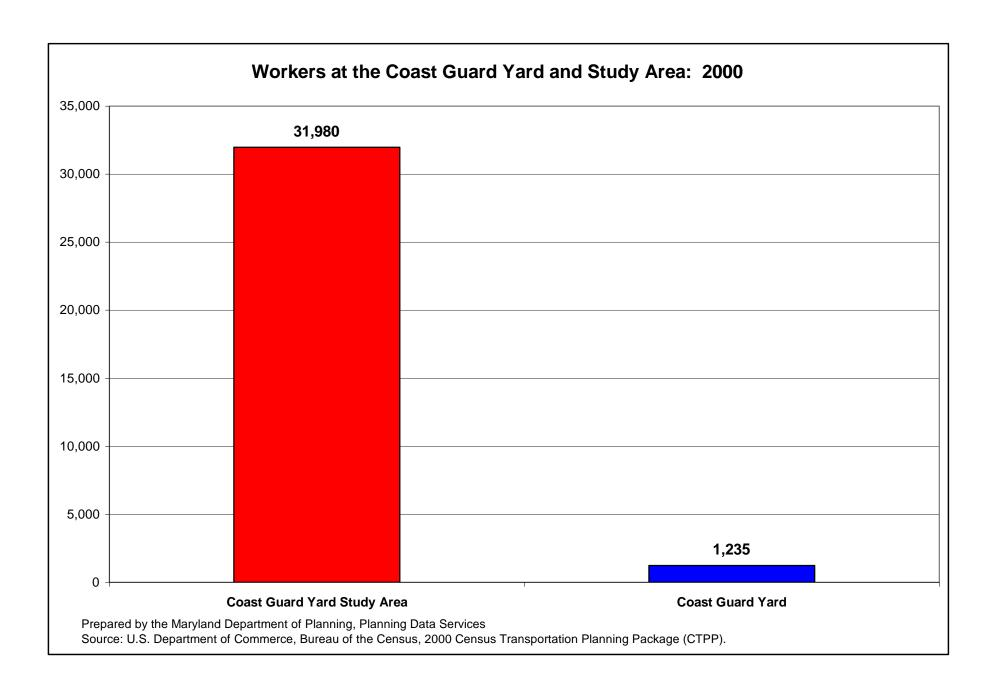
Coast Guard Yard Study Area

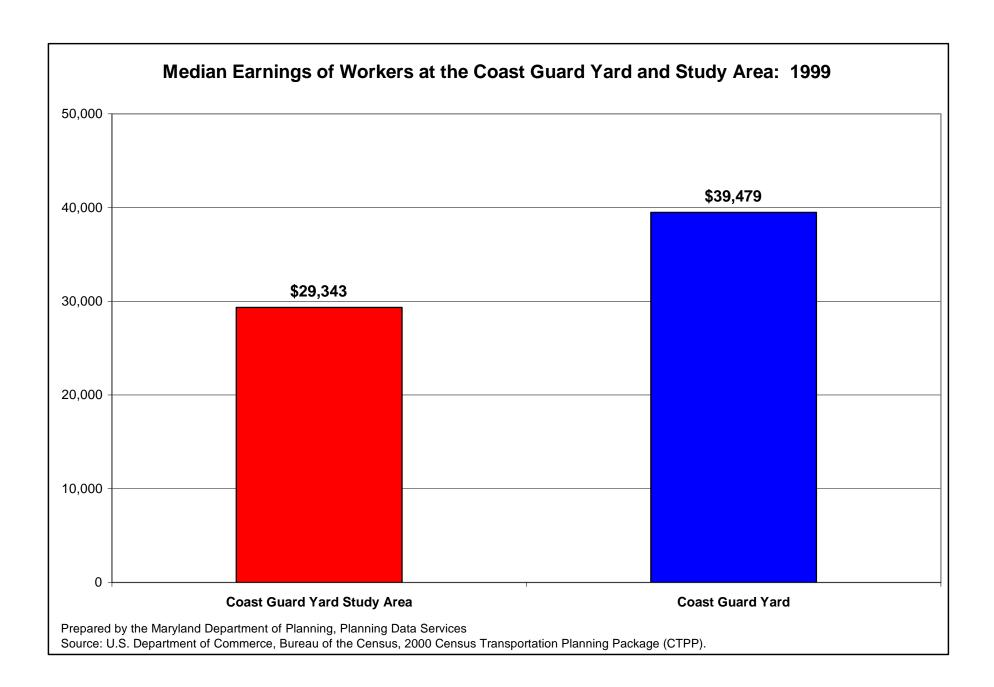
Reference Map - Coast Guard Yard Census 2000, Workers by Place of Work

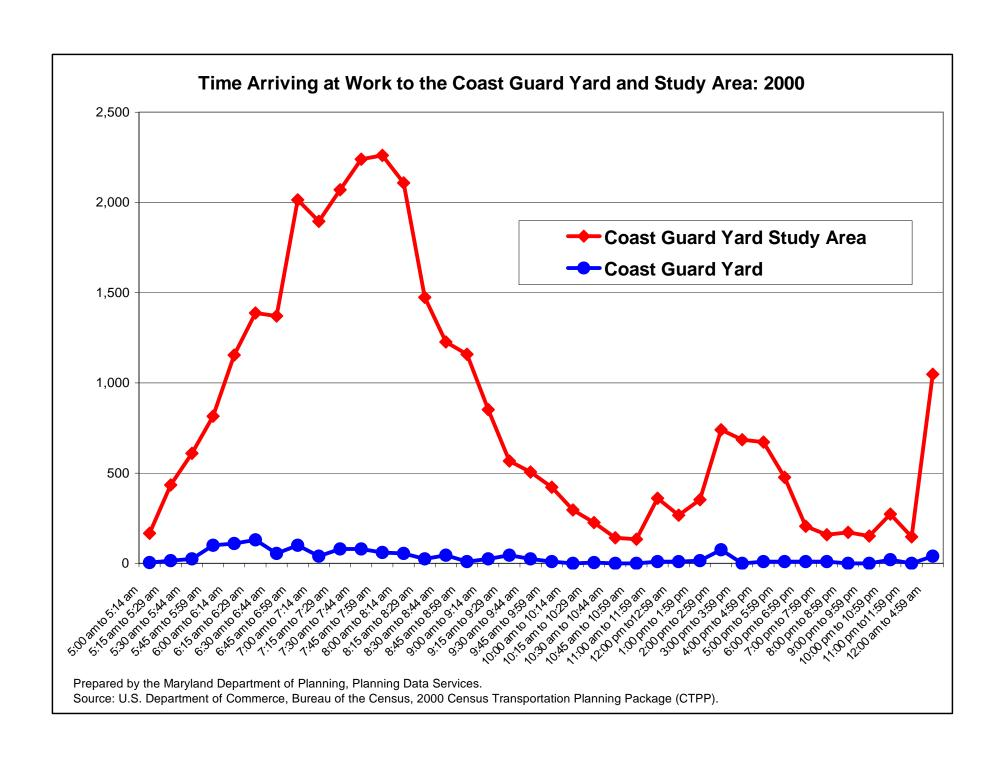


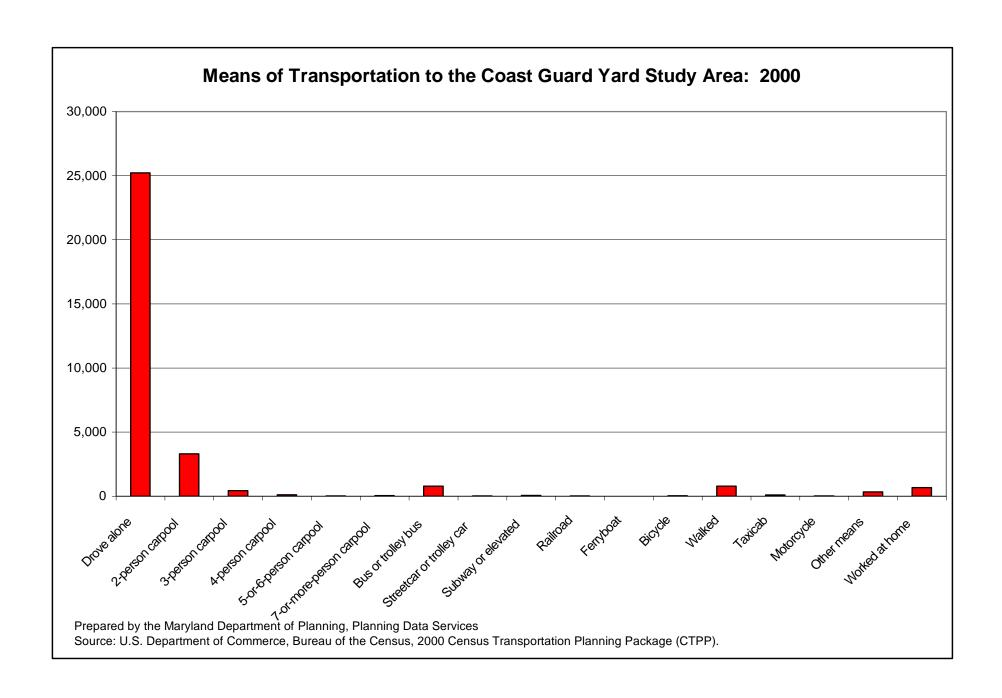


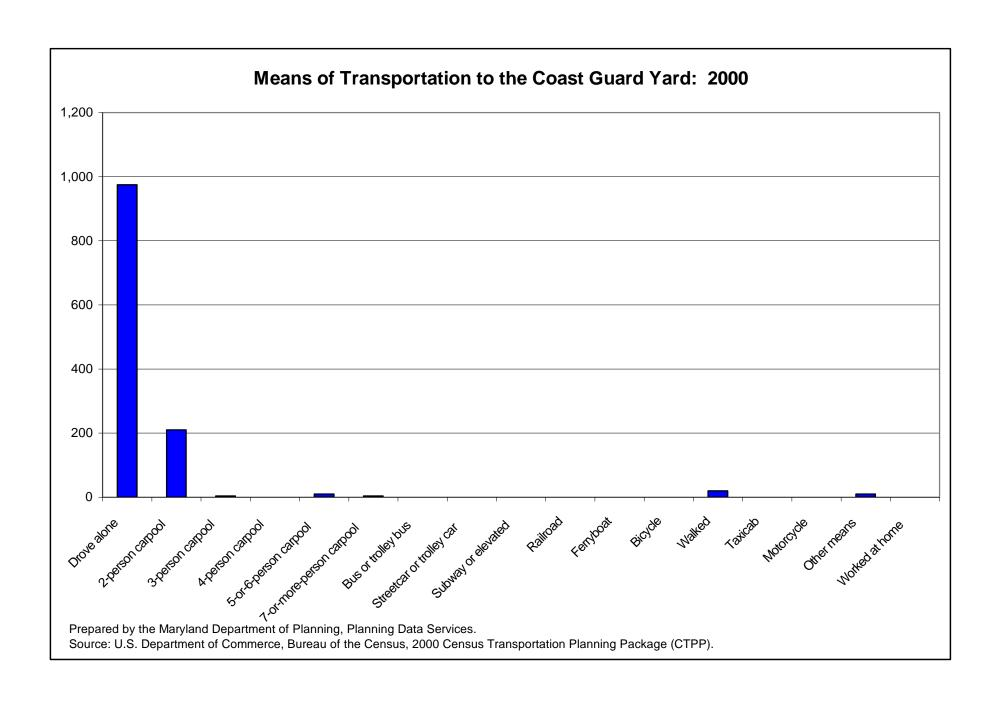
Miles

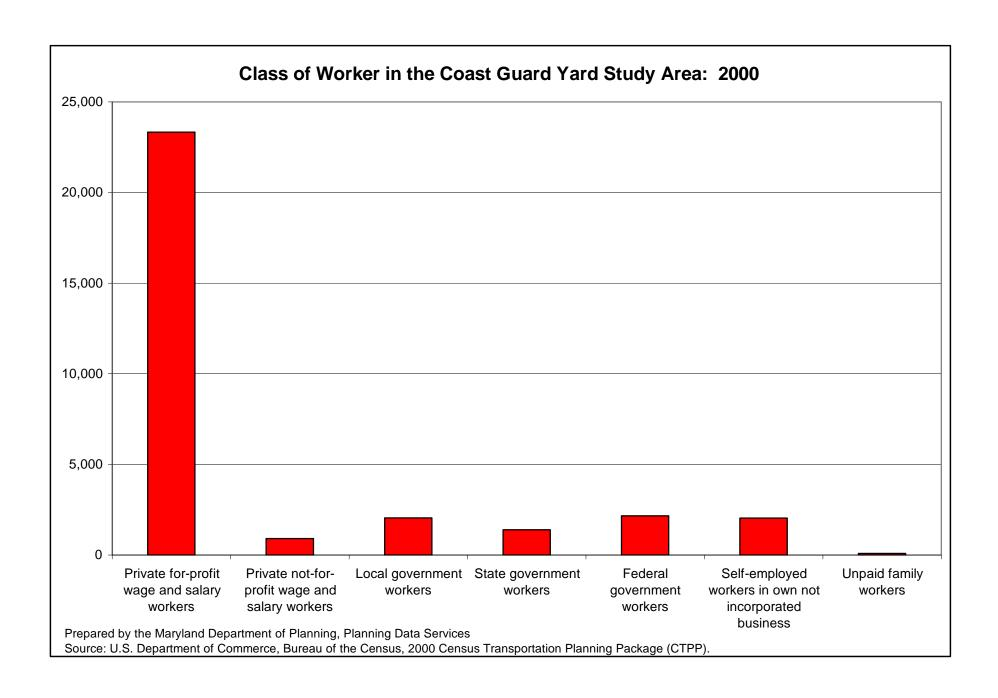


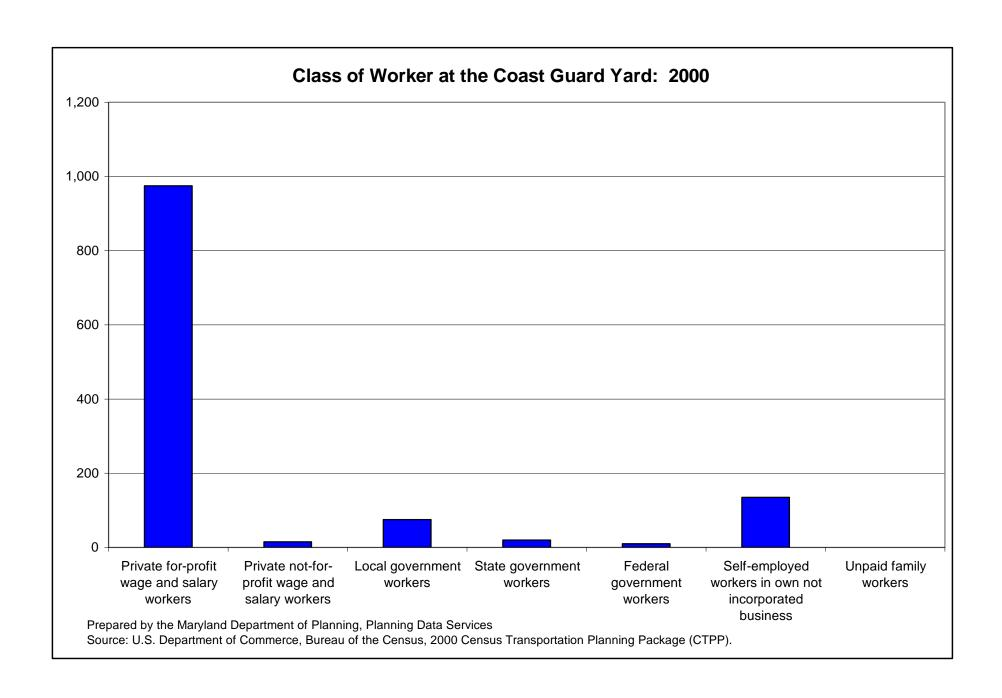


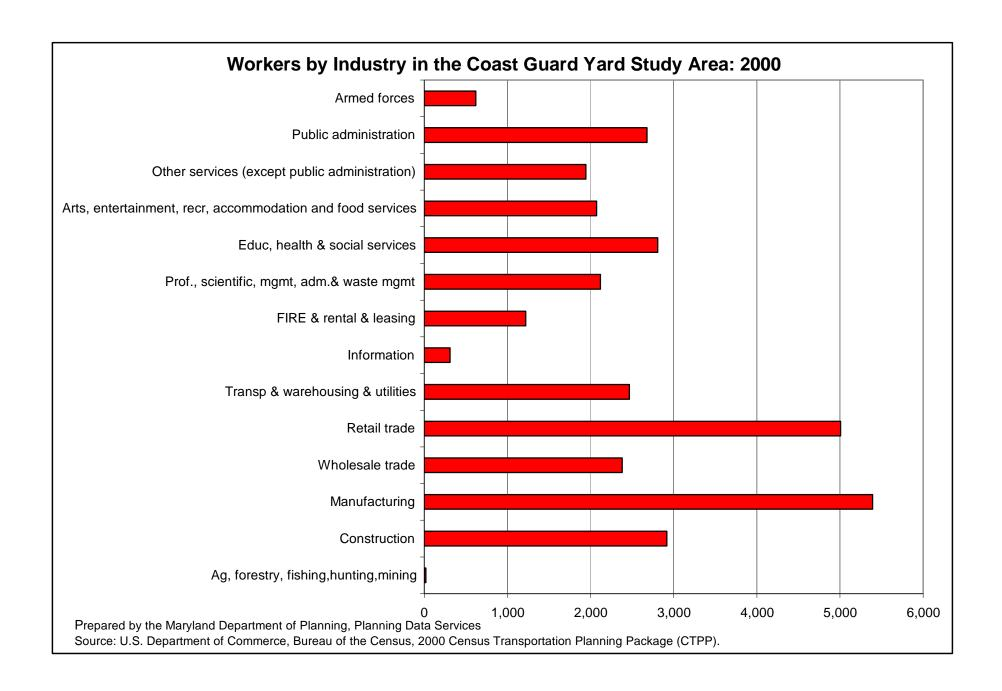


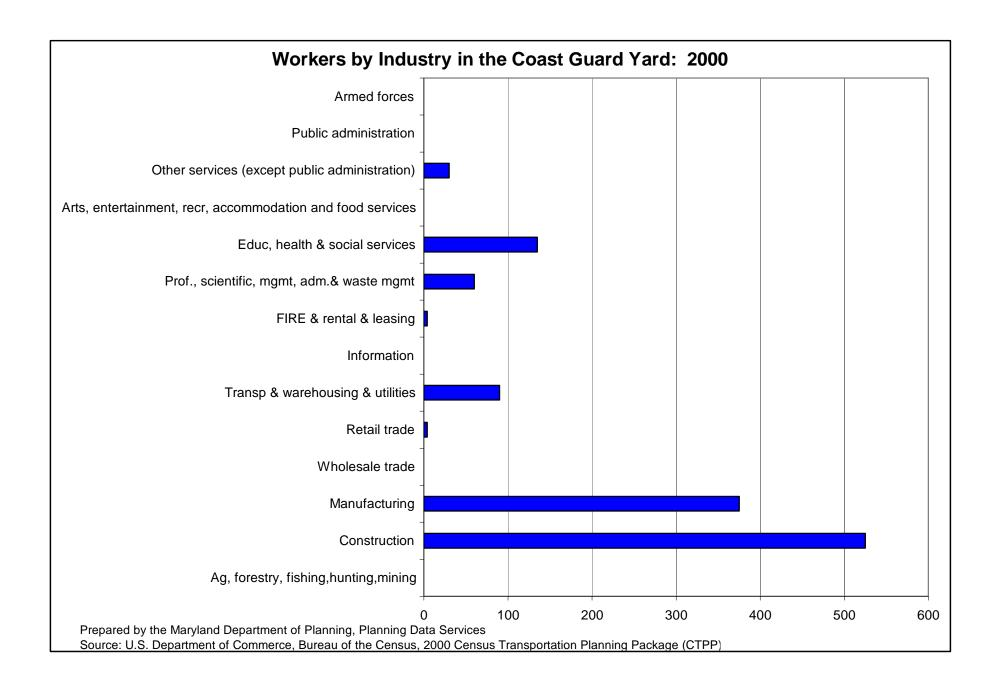


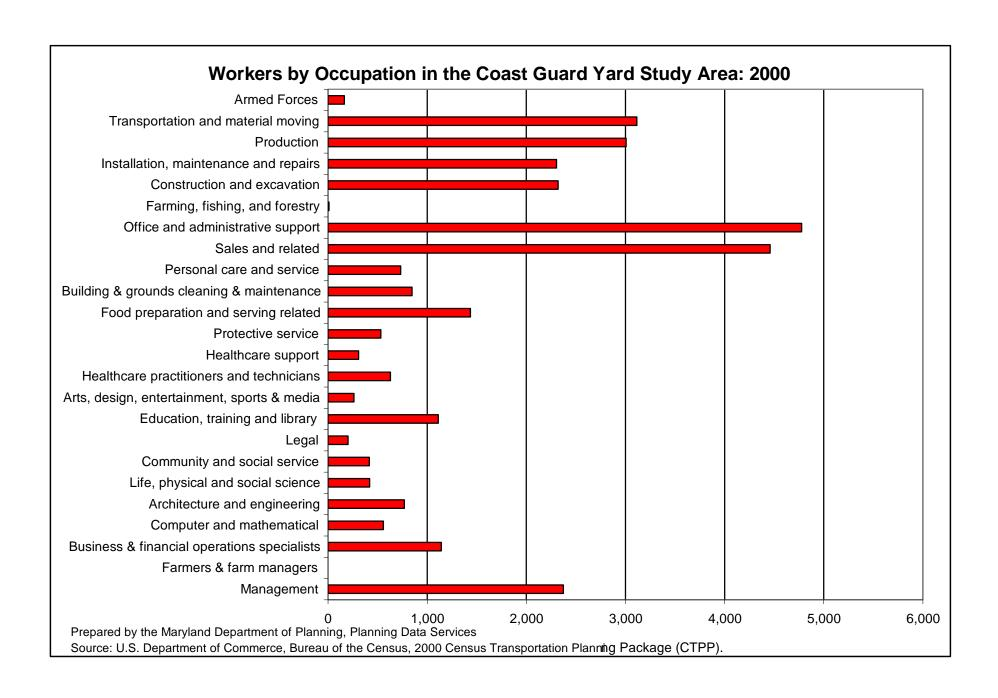


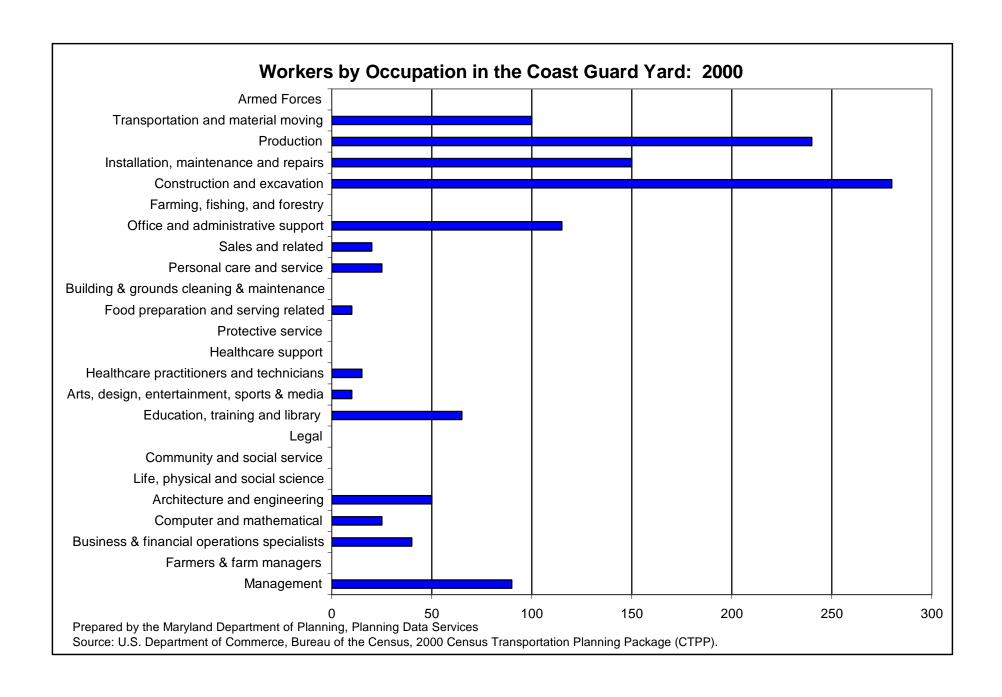












Projections of Persons, Households and Jobs in the

Coast Guard Yard Study Area

Reference Map - Coast Guard Yard Projections of Persons, Households & Jobs (Place of Work), 2000 - 2025



Study Area
Base Area

5 Miles

